

www.vtpi.org Info@vtpi.org 250-508-5150

Generated Traffic and Induced Travel

Implications for Transport Planning 22 May 2025

> Todd Litman Victoria Transport Policy Institute



Abstract

Traffic congestion tends to maintain equilibrium; traffic volumes increase until congestion delays discourage additional peak-period trips. If road capacity expands, peak-period trips increase until congestion again limits further traffic growth. The additional travel is called "generated traffic." Generated traffic consists of diverted traffic (trips shifted in time, route and destination), and induced vehicle travel (shifts from other modes, longer trips and new vehicle trips). Generated traffic often fills a significant portion of capacity added to congested urban roads.

Generated traffic has three implications for transport planning. First, it reduces the congestion reduction benefits of road capacity expansion. Second, it increases many external costs. Third, it provides relatively small user benefits because it consists of vehicle travel that consumers are most willing to forego when their costs increase. It is important to account for these factors in analysis. This paper defines types of generated traffic, discusses generated traffic impacts, recommends ways to incorporate generated traffic into evaluation, and describes alternatives to roadway capacity expansion.

A version of this paper was published in the *ITE Journal*, Vol. 71, No. 4, Institute of Transportation Engineers (<u>www.ite.org</u>), April 2001, pp. 38-47.

Todd Litman © 1998-2025

You are welcome and encouraged to copy, distribute, share and excerpt this document and its ideas, provided the author is given attribution. Please send your corrections, comments and suggestions for improvement.



Contents

. 2
. 3
. 6
12
14
15
18
20
21
25
27
28
29
30
. 3 . 6 12 14 15 20 21 25 27 28 29

Introduction

Traffic engineers often treat traffic as a liquid that must flow through the road system, but urban traffic often behaves more like a gas that expands to fill available space (Jacobsen 1997). Traffic congestion tends to maintain equilibrium: traffic volumes increase to the point that congestion delays discourage additional peak-period vehicle trips. Expanding congested roads attracts *latent demand*, trips from other routes, times and modes, and encourages longer and more frequent travel. This is called *generated traffic*, referring to additional peak-period vehicle traffic on a particular road. This consists in part of *induced vehicle travel*, which refers to absolute increases in vehicle miles travel (VMT) compared with what would otherwise occur (Hills 1996; Schneider 2018).

Generated traffic reflects the "law of demand," which states that a good's consumption generally increases as its price declines. Roadway improvements that reduce the user costs (i.e., the price) of driving encourage more vehicle travel. In the short-run generated traffic represents a shift along the demand curve; reduced congestion reduces travel time and vehicle operating costs. Over the long run it represents an outward shift in the demand curve as transport systems and land use patterns become more automobile dependent, so people must drive more to maintain a given level of accessibility to goods, services and activities (Deakin, et al. 2020).

This is not to ignore roadway expansion benefits, but generated traffic affects their nature. Accurate transport planning and project appraisal considers these three effects:

- 1. Generated traffic reduces the predicted congestion reduction benefits of road capacity expansion (a type of *rebound* effect).
- 2. Induced travel increases many costs, including user expenses, downstream congestion, crashes, parking costs, pollution, and other environmental impacts. Many of these costs are external and therefore inefficient and unfair.
- 3. The additional vehicle traffic provide relatively modest user benefits since it consists of marginal value vehicle-miles that consumers are most willing to forego if their costs slightly increase.

Ignoring these factors distorts planning decisions (Goodwin and Hopkinson 2023). Experts conclude, "...the economic value of a scheme can be overestimated by the omission of even a small amount of induced traffic. We consider this matter of profound importance to the value-for-money assessment of the road programme" (SACTRA 1994). "...quite small absolute changes in traffic volumes have a significant impact on the benefit measures...the proportional effect on scheme Net Present Value will be greater still" (Mackie, 1996), and "The induced travel effects of changes in land use and trip distribution may be critical to accurate evaluation of transit and highway alternatives" (Johnston, et al. 2001). Metz (2021) found that, expanding London's M25 motorway increased traffic volumes up to 23% two to three years after opening, but contrary to projections, failed to increase traffic speeds, reducing expected economic benefits.

This report describes how generated traffic can be incorporated into transport planning. It defines different types of generated traffic, discusses their impacts, and describes ways to incorporate generated traffic into transport modeling and planning, and provides information on strategies for using existing roadway capacity more efficiently.

Defining Generated Traffic and Induced Vehicle Travel

Generated traffic is the additional peak-period vehicle traffic that results from a road improvement, particularly urban roadway expansions. Congested roads cause people to defer less-urgent trips, change modes and destinations, and forego avoidable trips. Generated traffic consists of *diverted travel* (shifts in time and route) and *induced travel* (increased total motor vehicle travel). Highway expansion can stimulate sprawl (dispersed, automobile-dependent development) which further increasing per capita vehicle travel.

Below are examples of decisions that generate traffic:

- Consumers choose closer destinations when roads are congested and further destinations when traffic flows more freely. "I want to try the new downtown restaurant but traffic is a mess now. Let's just pick up something at the local deli." This also affects long-term decisions. "We're looking for a house within 40-minute commute time of downtown. With the new highway open, we'll considering anything as far as Midvalley."
- Travelers shift modes to avoid driving in congestion. "The post office is only five blocks away and with congestion so bad this time of day, I may as well walk there."
- Longer trips may seem cost effective when congestion is light but not when congestion is heavy. "We'd save \$5 on that purchase at the Wal-Mart across town, but it's not worth fighting traffic so let's shop nearby."

Extensive research indicates that people tend to have fixed travel time budgets, called *Marchetti's constant* (Litman 2021; Marchetti 1994). Regardless of conditions people devote about 75 daily minutes to personal travel (Ahmed and Stopher 2014). As a result, when travel speeds increase, so do travel distances. As a result, roadway improvements that increase traffic speeds tend to induce additional vehicle travel over the long run (Krol 2020). Rather than providing travel time savings, their benefits consist of access to larger geographic areas, which is lost if other travellers also drive more, resulting in more congestion delays.

Definitions

Generated Traffic: Additional peak-period vehicle trips on a particular roadway that occur when capacity is increased. This may consist of shifts in travel time, route, mode, destination and frequency.

Induced travel: An increase in total vehicle mileage due to roadway improvements that increase vehicle trip frequency and distance, but exclude travel shifted from other times and routes.

Latent demand: Additional trips that would be made if travel conditions improved (less congested, higher design speeds, lower vehicle costs or tolls).

Triple Convergence: Increased peak-period vehicle traffic volumes that result when roadway capacity increases, due to shifts from other routes, times and modes.

This is true of roadway expansions intended to reduce traffic congestion. Traffic congestion tends to maintain equilibrium: it increases to the point that delays discourage additional peak-period trips. If congested roads are expanded, motorists will make additional peak-period trips that they would otherwise forego, driving additional vehicle-miles.

Figure 1 illustrates this pattern. Traffic volumes grow until congestion develops, then the growth rate declines and achieves equilibrium, indicated by the curve becoming horizontal. A demand projection made during this growth period will indicate that more capacity is needed, ignoring the tendency of traffic volumes to eventually level off. If additional lanes are added there will be another period of traffic growth as predicted.

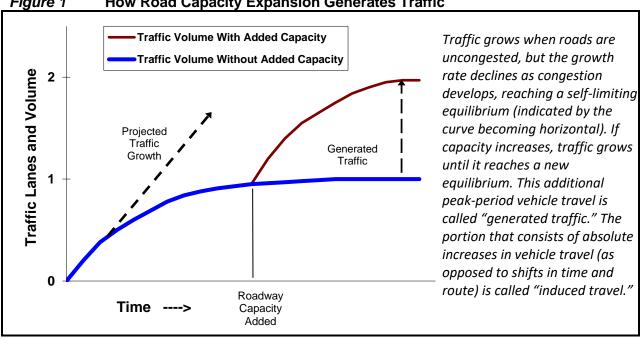


Figure 1 How Road Capacity Expansion Generates Traffic

Generated traffic can be considered from two perspectives. Highway planners are primarily concerned with the traffic generated on the expanded road segment, since this affects the project's congestion reduction benefits. A broader perspective is concerned with changes in total vehicle travel (induced travel) that affect overall benefits and costs. Table 1 describes various types of generated traffic. In the short term, most generated traffic consists of trips diverted from other routes, times and modes, called *Triple Convergence* (Downs 1992). Over the long term an increasing portion is induced travel. In some situations, adding roadway capacity can reduce overall network efficiency, called Braess's Paradox (Youn, Jeong and Gastner 2008).

Highway capacity expansion can induce additional vehicle travel on adjacent roads by increasing automobile dependency and sprawl (Byun, Park and Jang 2017). Anciaes, Cheng and Watkins (2025) comment, "an increase in road capacity will have the short-term effect of increasing road travel speeds, leading to more and longer trips and switching of modes and routes. However, in the long term this will influence households' residence location patterns, as it increases the radius of potential commuting areas. More households will choose to live farther away from their workplace as they can access it within an acceptable travel time by private car. However, the result of more households travelling for longer distances is an increase in road traffic volumes. This will occur up to a point where the available road capacity is insufficient to accommodate all users, which means that the road will become congested again."

Type of Generated Traffic	Category	Time Frame	Travel Impacts	Cost Impacts
Shorter Route – Improved road allows drivers to use			Small	
more direct route.	Diverted trip	Short term	reduction	Reduction
Longer Route – Improved road attracts traffic from				
more direct routes.	Diverted trip	Short term	Small increase	Slight increase
Time Change – Reduced peak period congestion				
reduces the need to defer trips to off-peak periods.	Diverted trip.	Short term	None	Slight increase
Mode Shift; Existing Travel Choices – Improved traffic				
flow makes driving relatively more attractive than other	Induced		Increased	Moderate to
modes.	vehicle trip	Short term	driving	large increase
Mode Shift; Changes in Travel Choice – Less demand			Increased	
leads to reduced rail and bus service, less suitable			driving,	
conditions for walking and cycling, and more automobile	Induced		reduced	Large increase,
ownership.	vehicle trip	Long term	alternatives	reduced equity
Destination Change; Existing Land Use – Reduced travel				
costs allow drivers to choose farther destinations. No				Moderate to
change in land use patterns.	Longer trip	Short term	Increase	large increase
Destination Change; Land Use Changes – Improved			More driving	Moderate to
access allows land use changes, especially urban fringe			and auto	large increase,
development.	Longer trip	Long term	dependency	equity costs
New Trip; No Land Use Changes – Improved travel time				
allows driving to substitute for non-travel activities.	Induced trip	Short term	Increase	Large increase
Automobile Dependency – Synergetic effects of			Increased	
increased automobile oriented land use and			driving, fewer	Large increase,
transportation system.	Induced trip	Long term	alternatives	reduced equity

Table 1Types of Generated Traffic

Some types of generated traffic represent diverted trips (trips shifted from other times or routes) while others increase total vehicle travel, reduce travel choices, and affect land use patterns.

What constitutes *short*- and *long-term* impacts can vary. Some short term effects, such as mode shifts, may accumulate over several years, and some long term effects, such as changes in development patterns, can begin almost immediately after a project is announced if market conditions are suitable. Roadway expansion impacts tend to include:

- *First order.* Reduced congestion delay, increased traffic speeds.
- *Second order.* Changes in time, route, destination and mode.
- Third order. Land use changes. More dispersed, automobile-oriented development.
- Fourth order. Overall increase in automobile dependency. Degraded walking and cycling conditions (due to wider roads and increased traffic volumes), reduced public transit service (due to reduced demand and associated scale economies, sometimes called the *Downs-Thomson paradox*), and social stigma associated with alternative modes (Noland and Hanson 2013, p. 75).

Such impacts can also occur in reverse: reducing urban roadway capacity often reduces total vehicle travel (CNU 2011; Goodwin 2002; ITDP 2012; ITF 2021) which is sometimes called *traffic evaporation* (EC 2004).

Measuring Generated Traffic and Induced Vehicle Travel

Numerous studies using various analysis methods have quantified generated traffic and induced travel impacts (Deakin, et al. 2020; WSP 2018). Their findings are summarized below:

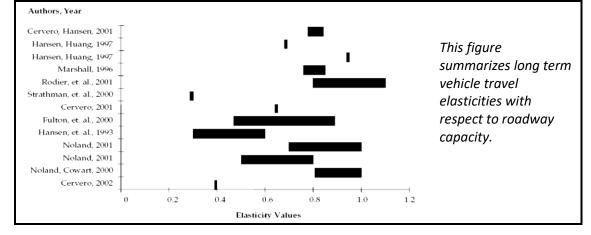
- The study, *Road Capacity as a Fundamental Determinant of Vehicle Travel* (Millard-Ball and Rosen 2025) analyzed how road supply affects traffic speeds, automobile accessibility, pedestrian connectivity, land development, transit service feasibility, plus residential and employment location decisions. It found that population and road supply affects total vehicle travel more than income and fuel prices, and since per capita vehicle travel peaked early in the Twenty First Century, road capacity is replacing income as the dominant factor affecting VMT.
- Mamkhezri and Khezri (2024) used 2000 to 2019 US state-level data to evaluate factors that affect vehicle miles travel (VMT). They found that fuel price and efficiency changes directly affect a state's VMT and have spillover effects in neighboring states. The direct price elasticity is estimated at -0.257, with a positive spillover impact of 0.036, yielding a total elasticity of -0.221. Induced travel exhibits a larger indirect effect than a direct effect, resulting in an overall impact of 0.276. Direct and total income elasticities are 0.194 and 0.146, respectively, while direct and total fuel economy rebound effects are 0.546 and 0.496, respectively. The number of licensed drivers, registered vehicles and urbanization also affect state vehicle travel.
- Analyses of 545 European cities indicates that urban highway expansion tends to increase vehicle traffic (Garcia-López, Pasidis, and Viladecans-Marsal 2020). The study indicates that each 1% increase in highway lane-kilometers typically increases total vehicle kilometers 1.2%. It found significantly less congestion in cities with road pricing and high quality rail transit. A 1% increase in lane kilometers increases congestion by 1.9% in cities without tolls but only 0.3% in cities with tolls and.1% more railroad kilometers decreases congestion 0.6% in a city without subways and 1.3% in a city where the majority of the railroad network consists of subways.
- Using sophisticated statistical analysis of traffic flow in 24 cities, Anupriya, Bansal and Graham (2023) found that increasing road network capacity does not substantially increase average travel speeds, and by increasing total traffic volumes can increase overall traffic disbenefits.
- The report, *The Congestion Con: How More Lanes and More Money Equals More Traffic* (TfA 2020) analyzed how roadway expansions affected per capita congestion delay in the 100 largest urbanized areas in the U.S. between 1993 and 2017. During that period governments spent more than \$500 billion on highway projects but congestion grew 144%, far more than population, and the regions that expanded roads the most tended to have more congestion growth than those that expanded less. The authors concluded that this resulted from generated traffic which filled the added capacity. plus the long-term effects of increased sprawl and increased per capita vehicle travel induced by the additional roadway capacity.
- Rahmana, Bakerb and Rahmanc (2020) found that Dhaka, Bangladesh intersection flyovers typically provide a one-minute time savings which increased vehicle trip generation by 35%.
- The National Center for Sustainable Transportation's <u>Induced Travel Calculator</u> (NCST 2019) estimates the incremental vehicle travel induced by increasing general-purpose or highoccupancy-vehicle (HOV) lane miles. Although calibrated for California's urbanized counties, but the methodology is transferable to other geographic areas.

- Detailed analysis by Hymel (2019) found that U.S. vehicle miles traveled increase in proportion with lane-mileage, and capacity expansion congestion relief generally vanishes within five years.
- A Statistical Model of Regional Traffic Congestion in the United States (Marshall 2016) used realtime traffic data to analyze factors that affected congestion in 74 U.S. urban regions. It found that more arterial capacity reduces congestion but more freeway capacity is not. It found that congestion increases with incomes so economic productivity increases population and incomes which increase congestion. It concludes that freeway expansions do not reduce congestion.
- Graham, McCoy and Stephens (2014) quantify roadway capacity expansion effects on aggregate urban traffic volume and density in U.S. cities using a mixed model propensity score estimator which accounts for confounding unobserved characteristics. They found that a 10% increase in lane miles increases average VMT 9% beyond 'natural growth.' They conclude that even major urban highway expansions can provide little or no long-term congestion reductions.
- A review by Handy and Boarnet (2014) found that *short-run* highway expansion elasticities generally range from 0.3 to 0.6, and *long-run* effects typically range from 0.6 to just over 1.0, meaning that each 10% increase in road capacity increases traffic volumes by 3-6% within two years, and 6-10% after about five years. They found that more recent studies using more sophisticated methodologies tend to find higher elasticities. They conclude that expanding congested urban highways is unlikely to reduce long run congestion or associated GHGs.
- Duranton and Turner (2008) found that in U.S. urban regions, vehicle travel increases
 proportionately to highway capacity due to four effects: increased driving by current residents,
 an inflow of new residents, and more transport intensive production activity. They conclude
 that, without congestion pricing, increasing road or public transit supply is unlikely to relieve
 congestion, and current roadway supply exceeds optimums.
- Cervero (2003) used data on freeway capacity, traffic volumes, demographic and geographic factors in California between 1980 and 1994. He estimated a 0.64 long-term elasticity of VMT with respect to traffic speed, meaning that a 10% speed increases VMT 6.4%, about a quarter of which results from land use changes (e.g., additional urban fringe development). He estimated that about 80% of additional roadway capacity is filled with additional peak-period travel, about half of which (39%) can be considered the direct result of the added capacity.
- Noland (2001) and (Noland and Lem 2002) used time-series travel data for various roadway types to evaluate induced travel. They found an elasticity of vehicle travel with respect to lane miles of 0.5 in the short run, and 0.8 in the long run. This means that half of increased roadway capacity is filled with added travel within about 5 years, and that 80% of the increased roadway capacity will be filled eventually.
- Leading U.K. transport economists concludes that the elasticity of travel volume with respect to travel time is -0.5 in the short term and -1.0 over the long term (SACTRA 1994), so increasing travel speeds 20% increases traffic volumes 10% in the short term and 20% over the long term. It estimated the following elasticity values for vehicle travel with respect to travel time: urban roads, short-term -0.27, long term -0.57; rural roads, short term -0.67, long term -1.33.
- Noland and Quddus (2006) found that increases in road space or traffic signal control systems that smooth traffic flow tend to induce additional vehicle traffic which quickly diminish any initial emission reduction benefits.

- Tennøy, Tønnesen and Gundersen (2019) found that Norwegian highway expansions provide only short-term congestion relief, and by increasing sprawled development, increase total traffic growth. They find that road authorities generally overlooked these effects.
- Yao and Morikawa (2005) analyzed the travel induced by high speed rail improvements between major Japanese cities. They calculate elasticities of induced travel (trips and VMT) with respect to fares, travel time, access time and service frequency for business and nonbusiness travel.
- Odgers (2009) found that Melbourne, Australia freeway traffic speeds did not increase as
 predicted following highway construction, apparently due to induced traffic. He concludes that,
 "major road infrastructure initiatives and the consequent economic investments have not yet
 delivered a net economic benefit to either Melbourne's motorists or the Victorian community."
- Burt and Hoover (2006) found that each 1% increase in road lane-kilometres per driving-age person increases per capita light truck travel 0.49% and car travel 0.27%, although they report that these relationships are not statistically significant, falling just outside the 80% confidence interval for cars and the 90% confidence interval for light trucks.
- Hymel, Small and Van Dender (2010) used 1966-2004 U.S. state-level cross-sectional time series data to evaluate how income, fuel price, road supply and traffic congestion affect vehicle miles travel (VMT). They find the elasticity of VMT with respect to statewide road density is 0.019 in the short run and 0.093 in the long run (a 10% increase in total lane-miles per square mile increases state vehicle mileage by 0.19% in the short run and 0.93% in the long run); with respect to total road miles is 0.037 in the short run and 0.186 in the long run (a 10% increase in lane-miles causes state VMT to increase 0.37% in the short run and 1.86% over the long run); and vehicle use with respect to congestion is -0.045 (a 10% increase in total regional congestion reduces regional VMT 0.45% over the long run), but this increases with income, assumedly because the opportunity cost of time increases with wealth. Their analysis indicates that long-run travel elasticities are typically 3.4–9.4 times short-run elasticities.
- The Handbook of Transportation Engineering finds that urban highway capacity expansion often fails to significantly increase travel speeds due to latent demand (Kockelman 2010). They conclude that the long-run elasticities of VMT with respect to roadspace is generally 0.5 to 1.0 after controlling for population growth and income, with values of almost 1.0, suggesting that new roadspace is totally filled by generated traffic where congestion is relatively severe.
- A meta-analysis by Schiffer, Steinvorth and Milam (2005) reached the following conclusions:
 - Induced travel effects exist The elasticity of VMT with respect to added lane-miles or reductions in travel time is generally greater than zero and the effects increase over time.
 - Short-term induced travel effects are smaller than long-term effects As measured by the increase in VMT with respect to an increase in lane-miles, short-term effects have an elasticity range from near zero to about 0.40, while long-term elasticities range from about 0.50 to 1.00.
 - Induced travel effects generally decrease with the size of the unit of study Larger effects are measured for single facilities while smaller effects are measured for regions and subareas.
 - Traditional four-step travel demand models do not fully address induced travel or induced growth
 Land use allocation methods overlook accessibility effects, trip generation often fails to account

for latent trips, many models overlook time-of-day shifts, and static traffic assignment algorithms may not account for queuing impacts on route shifts; all underestimating generated traffic.

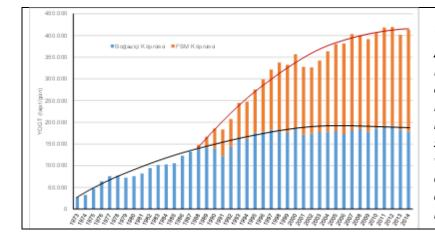
Figure 3 VMT With Respect to Road Capacity (Schiffer, Steinvorth and Milam 2005)



- Melo, Graham and Canavan (2012) found a positive relationship between urban highway expansion and vehicle travel in the U.S. between 1982 and 2009.
- Cervero and Hanson (2000) found the elasticity of VMT with respect to lane-miles to be 0.56, and an elasticity of lane-miles with respect to VMT of 0.33, indicating that roadway capacity expansion results in part from anticipated traffic growth.
- A comprehensive study found that in the U.S., a 10% increase in urban road density (lane-miles per square mile) increases per capita annual VMT by 0.7% (Barr 2000).
- Özuysal and Tanyel (2008) found the elasticity of travel per vehicle relative to Turkish state highway supply is 2.0 for private vehicles and 3.5 for commercial vehicles over 3-5 year periods.
- Analysis by Professor Ismail Sahin of Turkey's Yildiz Technical University shows that after new bridges were built in Istanbul, traffic volumes increased, representing induced vehicle trips, resulting in a new, higher level of congestion equilibrium.

Figure 4 Istanbul Bridge Traffic Volumes (Personal correspondence with Professor Ismail Sahin 2015)

Generated Traffic and Induced Travel: Implications for Transport Planning Victoria Transport Policy Institute



This graph shows Average Annual Daily Trips (AADTs) on Bosporus Bridge (blue bars) opened in 1973 and Fatih Sultan Mehmet (FSM) Bridge (orange bars) opened in 1988. This shows the tendency of traffic volumes to fill the new capacity and then reach equilibrium as congestion becomes selflimiting.

The amount of traffic generated by a road project varies depending on conditions. It is not capacity expansion itself that generates travel, it is the reduction in delay and therefore per-mile travel costs (Milam, et al. 2017). Expanding uncongested roads generates no traffic, although paving a dirt road or significantly raising roadway design speeds may induce more vehicle travel. In general, the more congested a road, the more traffic is generated by expansions. Increased capacity on highly congested roads often generates considerable traffic. Older studies of the elasticity of VMT growth with respect to increased roadway lane-miles performed during the early years of highway building (during the 1950s through 1970s) have little relevance for evaluating current urban highway capacity expansion. In developed countries, where most highway expansion now occurs on congested links, such projects are likely to generate considerable amounts of traffic, providing only temporary congestion reduction benefits.

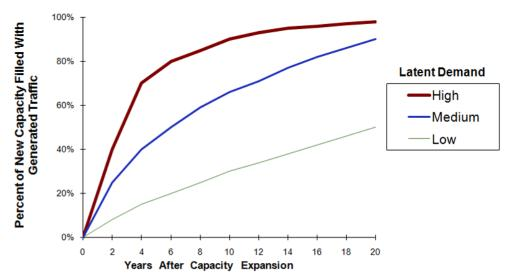
Gridlock?

People sometimes warn of roadway *gridlock* without some recommended action, such as roadway expansion. Such claims are usually exaggerated because they ignore traffic congestion's tendency toward equilibrium. Gridlock is a specific condition that occurs when backups in a street network block intersections, stopping traffic flow. Gridlock can be avoided with proper intersection design and traffic law enforcement. Increasing regional highway capacity can increase this risk by adding more traffic to surface streets where gridlock occurs.

Generated traffic usually accumulates over several years. Under typical urban conditions, more than half of added capacity is filled within five years of project completion by additional vehicle trips that would not otherwise occur, with continued but slower growth in later years (Goodwin 1998). Figure 5 shows typical generated traffic growth based on various studies. Techniques for modeling these impacts are described in the next section.

Figure 5 Elasticity of Traffic Volume With Respect to Road Capacity

Generated Traffic and Induced Travel: Implications for Transport Planning Victoria Transport Policy Institute



This illustrates traffic growth on a road after its capacity increases. About half of added capacity is typically filled with new traffic within a decade of construction. (Based on cited studies)

Modeling Generated Traffic and Induced Travel

Traffic congestion tends to maintain equilibrium: it increases to the point that delays cause some travellers to shift time, mode, route or destination. To predict generated traffic transport models must incorporate "feedback" reflecting how congestion affects travel behavior including long-term changes in transport and land use patterns. Because these relationships are nonlinear, small amounts of generated traffic can significantly affect roadway project cost efficiency.

All current traffic models can predict route and mode shifts, and some can predict changes in trip frequency, scheduling and destination, but few incorporate feedback on long-term effects such as the tendency of highway expansions to increase automobile-dependent urban fringe development where households own more vehicles and drive more annual miles than they would if located in more central, multimodal areas (Milam, et al. 2017; Næss, Nicolaisen and Strand 2012). As a result, current models overestimate highway expansion costs and underestimate long-term induced vehicle travel, and associated costs, including downstream traffic and parking congestion, crashes and pollution emissions (Deakin, et al. 2020).

Volker, Lee, and Handy (2020) examined the evaluation methods used in five recent highway project. They found that conventional analyses frequently fail to account for induced travel effects, which exaggerated their benefits and underestimated their environmental costs. The authors used this information to develop the National Center for Sustainable Transportation's **Induced Travel Calculator**, which estimates the incremental vehicle travel induced by adding general-purpose or high-occupancy-vehicle (HOV) lane miles to roadways. The Rocky Mountain Institute used this methodology to develop the **SHIFT Calculator** which predicts induced vehicle travel and emissions from capacity expansions of large roadways for U.S. urban regions.

Ramsey (2005) found that a suburban highway expansion project's net benefits declined 50% if the project caused just 2% of the regional population to move from urban to suburban locations. Similarly, Næss, Nicolaisen and Strand (2012) found that ignoring some induced traffic effects significantly affected the estimated value of a proposed Copenhagen, Denmark highway expansion. When induced travel was considered the results show lower travel time savings and more adverse environmental impacts, resulting in significantly lower benefit-cost ratio. They conclude that, "By exaggerating the economic benefits of road capacity increase and underestimating its negative effects, omission of induced traffic can result in over-allocation of public money on road construction and correspondingly less focus on other ways of dealing with congestion and environmental problems in urban areas." Analysis of urban highway expansion impacts on total emissions by Williams-Derry (2007) indicates that construction and induced vehicle travel emission quickly exceed any emission reductions from less congestion.

A study, *Climate Emissions Analysis: Metro's Indirect Impact on Greenhouse Gas Emissions* (METRO 2022) found that the emissions reduced by public transit and active transportation improvements in Los Angeles are more than offset by planned freeway expansions, particularly over the long run.

Transportation modelers have developed techniques for incorporating full feedback (SACTRA 1994; Loudon, Parameswaran and Gardner 1997; Schiffer, Steinvorth and Milam 2005). This recognizes that expanding the capacity of congested roads increases the number and length of trips in a corridor. Federal clean air rules require that these techniques be used in metropolitan transportation models to evaluate the effects transport system changes have on vehicle

emissions, but many metropolitan planning organizations have yet to comply, and few models used in medium and small cities have full feedback. Full feedback is necessary to accurately predict future congestion and traffic speeds, and the incremental costs and benefits of alternatives. Models that lack feedback tend to overestimate future congestion problems and overestimate capacity expansion benefits.

Models that fail to consider generated traffic were found to overvalue roadway capacity expansion benefits by 50% or more (Williams and Yamashita 1992). Another study found that the ranking of preferred projects changed significantly when feedback is incorporated into project assessment (Johnston and Ceerla 1996). Ignoring generated traffic tends to skew planning decisions toward highway projects and away from No Build and transportation demand management alternatives such as road pricing, transit improvements and commute trip reduction programs. UK Department for Transport's *Transport Analysis Guidance* (DfT 2007), includes a section on *Variable Demand Modelling*

(<u>www.dft.gov.uk/webtag/documents/expert/unit3.10.1.php</u>) which describes methods for incorporating induced travel demand into project appraisal.

Short Cut Methods of Incorporating Induced Demand

Based on comments by Phil Goodwin, 2001.

The easiest way to incorporate induced demand into conventional traffic models is to apply an overall demand elasticity to forecasted changes in travel speed, calculated either:

- Elasticities applied to generalized costs (travel time and financial costs) using a price elasticity (about 0.3 for equilibrium, less for short term), with monetized travel time costs. The time elasticity is generally about -0.5 to -0.8 or so, though this is highly dependent on context. Where to apply it depends on the model used. With a fixed trip matrix altered only by reassignment, apply elasticities to each separate cell, or the row and column totals, or the overall control total depending on how short the short cut has to be. Or add a separate test at the end.
- or
- Direct application of a 'capacity elasticity,' i.e. percent change in vehicle miles resulting from a 1% change in highway capacity, for which lane miles is sometimes used as a proxy, the elasticity in that case usually coming out at about -0.1. This will tend to underestimate the effect if the capacity increase is concentrating on bottlenecks.

Care is needed if the basic model has cost-sensitive distribution and mode split, as this will already account for some induced traffic. Induced traffic consists of several types of travel changes that make vehicle miles "with" a scheme different from "without," including re-assignment to longer routes and increased trip generation. Although time-shifting is not induced traffic, it has similar effects on congestion reduction benefits and is often a large response. Ideally you iterate on speed and allow for the effect from retiming of journeys, and separate the various behavioural responses which make up induced traffic. These short cuts are subject to bias, but less than the bias introduced by assuming zero induced traffic.

Land Use Impacts

An important issue related to generated and induced travel is the degree to which roadway improvements affect land use patterns, and in particular, whether highway capacity expansion stimulates lower-density, urban fringe development (i.e., urban sprawl), and the costs to society that result (Deakin, et al. 2020; ICF Consulting 2005). Land use changes are one category of induced travel. Such changes take a relatively long time to occur, and are influenced by additional factors, but they are durable effects with a variety of economic, social and environmental impacts.

Urban economists have long realized that transportation planning decisions affect land use development patterns. Different types of transportation improvements tend to cause different types of land use development patters: highway improvements tend to encourage lowerdensity, automobile-oriented urban-fringe development while transit improvements tend to encourage compact, multi-modal infill, although the exact types of impacts vary depending on specific conditions and the type of transportation improvements implemented (Rodier, et al. 2001; Boarnet and Chalermpong 2002; Nilsen, Stigen and Stevik 2024;).

Some researchers claim that investing in road construction does not lead to the sprawl (Hartgen 2003), although the evidence indicates otherwise. Even in relatively slow-growth regions with modest congestion problems, highway expansions increase suburban development by 15-25%. These effects are likely to be much greater in large cities with significant congestion, where peak-period traffic congestion limits commute trip distances, and increased roadway capacity would significantly improve automobile access to urban fringe locations. This is particularly true if the alternative is to implement Smart Growth development policies and improved walking, cycling and transit transportation.

There has been considerable debate over the benefits and costs of sprawl and Smart Growth. Table 2 summarizes some benefits that tend to result from reduced sprawl.

<u> </u>					
Economic	Social	Environmental			
Reduced development and public service costs.		Greenspace and wildlife habitat preservation.			
Consumer transportation cost	Improved transportation choice,	Reduced air pollution.			
savings.	particularly for nondrivers.	Reduce resource consumption.			
Economies of agglomeration.	Improved housing choices.	Reduced water pollution.			
More efficient transportation.	Community cohesion.	Reduced "heat island" effect.			

Table 2Smart Growth Benefits (Ewing and Hamidi 2014; Litman 2016)

Costs of Induced Travel

Driving imposes a variety of costs, including many that are external, that is, not borne directly by users. Table 3 illustrates one estimate of the magnitude of these costs. Other studies show similar costs, with average values of 10-30¢ per vehicle-kilometer, and more under urban-peak conditions (Litman 2003).

Cost Item	Examples	Vehicle-Year	Vehicle-Mile	
Bundled private sector costs	Parking funded by businesses	\$337-1,181	2.7-9.4 cents	
Public infrastructure and	Public roads, parking funded by			
services	local governments	\$662-1,099	5.3-8.8 cents	
	External crash damages to vehicles,			
Monetary externalities	medical expenses, congestion.	\$423-780	3.4-6.2 cents	
	Environmental damages, crash			
Nonmonetary externalities	pain.	\$1,305-3,145	10.4-25.2 cents	
Totals		\$2,727-6,205	22-50 cents	

Table 3	Motor Vehicle Indirect and External Costs	(Delucchi 1996)

This table summarizes an estimate of motor vehicle indirect and external costs. (US 1991 Dollars)

Any incremental external costs of generated traffic should be included in project evaluations, "incremental" meaning the difference between the external costs of the generated travel and the external costs of alternative activities. For diverted traffic this is the difference in external costs between the two trips. For induced travel this is the difference in external costs between the trip and any non-travel activity it replaces, which tends to be large since driving has greater external costs than most other common activities. Most generated traffic occurs under urbanpeak travel conditions, when motor vehicle external costs are greatest, so incremental external costs tend to be high.

Incremental external costs depend on road system conditions and the type of generated traffic. Generated traffic often increases downstream congestion (for example, increasing capacity on a highway can add congestion on surface streets, particularly near on- and off-ramps). In some conditions adding capacity actually increases congestion by concentrating traffic on a few links in the network and by reducing travel alternatives, such as public transit (Arnott and Small 1994). Air emission and accident rates per vehicle-mile may decline if traffic flows more freely, but these benefits decline over time and are usually offset as generated traffic leads to renewed congestion and increased vehicle travel (Cassady, Dutzik and Figdor 2004).

Table 4 compares how different types of generated traffic affect costs. All types reduce user travel time and vehicle costs. Diverted trips have minimal incremental costs. Longer trips have moderate incremental costs. Shifts from public transit to driving may also have moderate incremental costs, since transit service has significant externalities but also experiences economies of scale and positive land use impacts that are lost if demand declines. Induced trips have the largest incremental costs, since they increase virtually all external costs. Longer and induced vehicle trips can lead to more automobile dependent transportation and land use over the long term. These costs are difficult to quantify but are probably significant (Ewing and Hamidi 2014).

Table 4 Cost impacts of Roadway Capacity Expansion				
Costs Reduced	Costs Increased			
	Diverted Trips	Longer Trips	Induced Trips	
Travel TimeVehicle Operating Costs			Downstream congestionRoad facilitiesParking facilities	
 Per-mile crash rates (if implemented in conjunction with roadway design improvements, but these are often offset if traffic speeds increase). 		 Downstream congestion Road facilities Traffic services Per-capita crash rates Pollution emissions 	 Traffic services Per-capita crash rates Pollution emissions Noise Resource externalities Land use impacts 	
 Per-mile pollution emissions (if congestion declines, but these may be offset if traffic speeds increase). 	 Downstream congestion 	 Noise Resource externalities Land use impacts Barrier effect 	 Barrier effect Transit efficiency Equity Vehicle ownership costs 	

Table 4 Cost Impacts of Roadway Capacity Expansion

Increased roadway capacity tends to reduce two costs, but increases others.

The incremental external costs of road capacity expansion tend to increase over time as the total amount of generated traffic grows and an increasing portion consists of induced motor vehicle travel and trips.

Table 5 proposes default estimates of the incremental external costs of different types of generated traffic. These values can be adjusted to reflect specific conditions and analysis needs.

Table 5	Estimated Incremental External Costs of Generated Traffic
---------	-----------------------------------------------------------

Туре	Description Cost Per Mile	
	Trips shifted from off-peak to peak, or from	
Time and route shift	another route.	5 cents
Transit-to-Auto mode shift,	Trips shifted from transit to driving alone, and	
and longer trips	increased automobile trip lengths.	15 cents
	Additional motor vehicle trip, including travel	
Induced vehicle trip	shifted from walking, cycling and ridesharing.	30 cents.

This table indicates the estimated incremental costs of different types of generated traffic.

There is considerable debate concerning the emission impacts of roadway expansion (TRB 1995). Although expanding congested roadways may sometimes reduce per-kilometer emission rates, it generally increases total emissions, particularly over the long run by increasing high traffic speeds (more than 80 kms/hr), and by inducing more vehicle travel. According to a study by the Norwegian Centre for Transport Research (TØI 2009):

"Road construction, largely speaking, increases greenhouse gas emissions, mainly because an improved quality of the road network will increase the speed level, not the least in the interval where the marginal effect of speed on emissions is large (above 80km/hr). Emissions also rise due to increased volumes of traffic (each person traveling further and more often) and because the modal split changes in favor of the private car, at the expense of public transport and bicycling."

Table 6 summarizes roadway improvement emission impacts, including effects on emission rates per vehicle mile, increases in total vehicle mileage, and emissions from road construction and maintenance activities.

Table 6 Roadway Expansion Greenhouse Gas Emission impacts (19/12009)				
	General Estimates	Large Cities	Small Cities	Intercity Travel
Emission reductions		Short term	Depends on	Depends on
per vehicle-kilometer		reductions. Stable	situation, ranging	situation. Emissions
due to improved and		or some increase	from no change	may decline or
expanded roads.		over the long-term.	to large increases.	increase.
Increased vehicle				
mileage (induced	A 10% reduction in			
vehicle travel), short	travel time increases	Significant emission	Moderate	Moderate emission
term (under five years)	traffic 3-5%	growth	emission growth	growth
Increased vehicle				
mileage (induced	A 10% reduction in			
travel), long term	travel time increases	Significant emission	Moderate	Moderate emission
(more than five years)	traffic 5-10%	growth	emission growth	growth
	12 tonnes of CO ₂			
	equivalent for 2-lane			
Road construction and	roads and 21 tonnes	Road construction emissions are relatively modest compared		
improvement activity	for 4-lane roads.	with traffic emissions.		
	33 tonnes of CO ₂			
Roadway operation	equivalent for 2-lane			
and maintenance	roads and 52 tonnes	Road operation and maintenance emissions are relatively		
activity	for 4-lane roads.	modest compared with traffic emissions.		

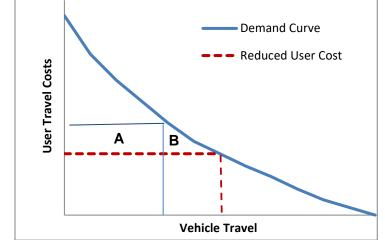
Table 6Roadway Expansion Greenhouse Gas Emission Impacts (TØI 2009)

This table summarizes roadway improvement emission impacts according to research by the Norwegian Centre for Transport Research.

Calculating Consumer Benefits

Generated traffic represents increased mobility, which provides consumer benefits. However, these benefits tend to be modest because generated traffic consists of marginal value trips, the trips that people are most willing to forego. To calculate these benefits economists use the *Rule of Half*, which states that the benefits of additional travel are worth half the per-trip saving to existing travelers, as illustrated in Figure 6 by the fact that B is a triangle rather than a rectangle.

Figure 6 Vehicle Travel Demand Curve Illustrating the Rule-of-Half



Reduced user costs (downward shift on Y axis) increases vehicle travel (rightward shift on X axis). Rectangle A shows savings to existing trips. Triangle B shows generated travel benefits.

Explanation of the "Rule of Half"

When consumers change their travel in response to a financial incentive, the net consumer surplus averages half of their price change (called the "rule of half"). Let me illustrate.

Let's say that by purchasing a hybrid or electric car, your vehicle operating costs decline from 20¢ to 10¢ per mile, in response you increase 10,000 to 11,000 annual vehicle-miles. The added vehicle-miles have small incremental value to you, between 0¢ and 10¢. If you consider the additional mile worth less than 0¢ (i.e., it has no value), you would not take it. If you considered it worth more than 10¢ per mile, you would have driven that mile without the price reduction. Of the 1,000 miles added we can assume that the average net benefit to users (called the *consumer surplus*) is the mid-point of this range, that is, 5¢ per vehicle mile. Thus, we can calculate the value of the added miles as 5¢ times 1,000 added miles. Conversely, a 10¢ per mile price increase that reduces vehicle travel by 1,000 miles imposes a *net cost* to consumers of \$50.

Some people complicate this analysis by trying to track individual changes in consumer travel time, convenience and vehicle operating costs, but that is unnecessary information. All we need to know to value the net consumer surplus is the perceived change in price, either positive or negative, and the resulting change in consumption. This incorporates all of the complex trade-offs that consumers make between money, time, convenience and the value off mobility.

Because induced travel provides relatively small user benefits, and imposes external costs such as downstream congestion, parking costs, accident risk imposed on other road users, pollution

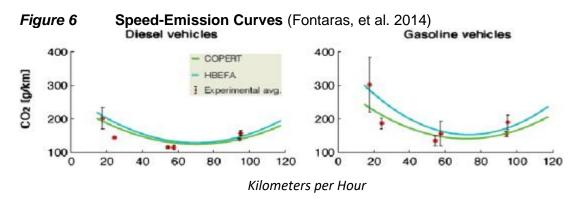
emissions, sprawl and other environmental costs, the ratio of benefits to costs, and therefore total net benefits of travel, tend to decline as more travel is induced.

Failing to account for the full impacts of generated and induced travel tends to exaggerate the benefits of highway capacity expansion and undervalue alternatives such as transit improvements and pricing reforms (Romilly 2004). Some newer project evaluation models, such as the FHWA's SMITE and STEAM sketch plan programs, incorporate generated traffic effects including the Rule of Half and some externalities (FHWA 1998; Wang, Zhong and Hunt 2019).

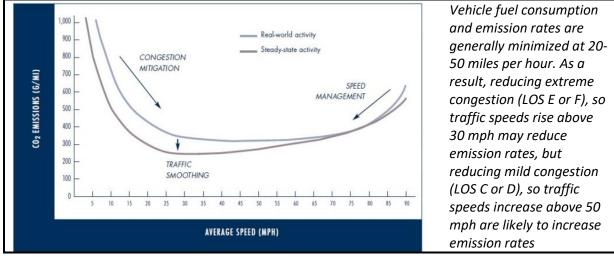
The benefits of increased mobility are often capitalized into land values. For example, a highway improvement can increase urban periphery real estate prices, or a highway offramp can increase nearby commercial land values. Because this increase in land values is an economic transfer (land sellers gain at the expense of land buyers), it is inappropriate to add increased real estate values and transport benefits, such as travel time savings (which represent true resource savings). This would double count benefits.

Emission Impacts

Highway expansion advocates sometimes claim that by reducing traffic congestion, such projects will reduce air pollution emissions, but research indicates that this is generally untrue (Noland and Quddus 2006). Per-mile emission rates are generally minimized at 20-50 miles per hour, as indicated in Figures 7 and 8. As a result, reducing extreme congestion (LOS E or F), so traffic speeds rise above 30 mph may reduce emission rates, but reducing mild congestion (LOS C or D), so traffic speeds increase above 50 mph are likely to increase emission rates, and if roadway expansions induce additional vehicle travel they are likely to increase total emissions.





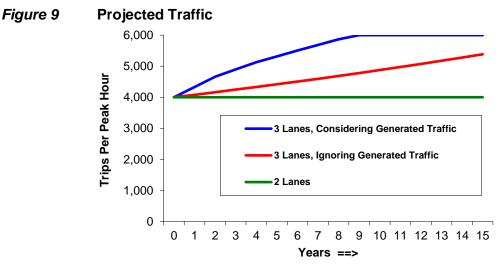


As a result, roadway expansions that reduce extreme congestion may reduce emission rates in the short run, but these impacts are generally small and more than offset over the long run by more high-speed driving and induced vehicle travel. In contrast, other congestion reduction strategies, such as high quality public transit, High Occupancy Vehicle (HOV) lanes, efficient road pricing, and commute trip reduction programs, provide much greater emission reductions (Litman 2019).

Example

A four-lane, 10-kilometer highway connects a city with nearby suburbs. The highway is congested 1,000 hours per year in each direction. Regional travel demand is predicated to grow at 2% per year. A proposal is made to expand the highway to six lanes, costing \$25 million in capital expenses and adding \$1 million in annual highway operating expenses.

Figure 9 illustrates predicted traffic volumes. Without the project peak-hour traffic is limited to 4,000 vehicles in each direction, the maximum capacity of the two-lane highway. If generated traffic is ignored the model predicts that traffic volumes will grow at a steady 2% per year if the project is implemented. If generated traffic is considered the model predicts faster growth, including the basic 2% growth plus additional growth due to generated traffic, until volumes levels off at 6,000 vehicles per hour, the maximum capacity of three lanes.

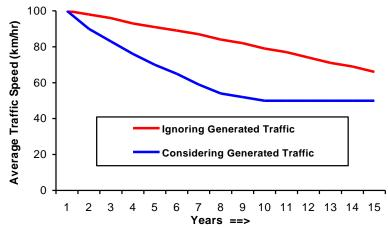


If generated traffic is ignored the model predicts that traffic volumes will grow at a steady 2% per year if the project is implemented. If generated traffic is considered the model predicts a higher initial growth rate, which eventually declines when the road once again reaches capacity and becomes congested. (Based on the "Moderate Latent Demand" curve from Figure 3)

The model divides generated traffic into diverted trips (changes in trip time, route and mode) and induced travel (increased trips and trip length), using the assumption that the first year's generated traffic represents diverted trips and later generated traffic represents induced travel. This simplification appears reasonable since diverted trips tend to occur in the short-term, while induced travel is associated with longer-term changes in consumer behavior and land use patterns.

Roadway volume to capacity ratios are used to calculate peak-period traffic speeds, which are then used to calculate travel time and vehicle operating cost savings. Congestion reduction benefits are predicted to be significantly greater if generated traffic is ignored, as illustrated in Figure 10.





Ignoring generated traffic exaggerates future traffic speeds and congestion reduction benefits.

Incremental external costs are assumed to average 10¢ per vehicle-km for diverted trips (shifts in time, route and mode) and 30¢ per vehicle-km for induced travel (longer and increased trips). User benefits of generated traffic are calculated using the Rule-of-Half.

Three cases where considered for sensitivity analysis. *Most Favorable* uses assumptions most favorable to the project, *Medium* uses values considered most likely, and *Least Favorable* uses values least favorable to the project. Table 7 summarizes the analysis.

Data Input	Most Favorable	Medium	Least Favorable
Generated Traffic Growth Rate (from Figure 3)	L	Μ	Н
Discount Rate	6%	6%	6%
Maximum Peak Vehicles Per Lane	2,200	2,000	1,800
Before Average Traffic Speed (km/hr)	40	50	60
After Average Traffic Speed (km/hr)	110	100	90
Value of Peak-Period Travel Time (per veh-hr)	\$12.00	\$8.00	\$6.00
Vehicle Operating Costs (per km)	\$0.15	\$0.12	\$0.10
Annual Lane Hours at Capacity Each Direction	1,200	1,000	800
Diverted Trip External Costs (per km)	\$0.00	\$0.10	\$0.15
Induced Travel External Costs (per km)	\$0.20	\$0.30	\$0.50
Net Present Value (millions)			
NPV Without Consideration of Generated Traffic	\$204.8	\$45.2	-\$9.8
NPV With Consideration of Generated Traffic	\$124.5	-\$32.1	-\$95.7
Difference	-\$80.3	-\$77.3	-\$85.8
Benefit/Cost Ratio			
Without Generated Traffic	6.90	2.30	0.72
With Generated Traffic	3.37	0.59	0.11

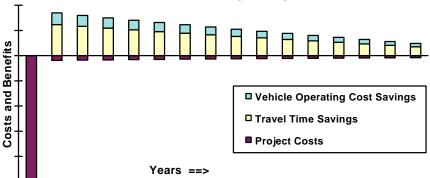
Table 7	Analysis of Three Cases
---------	-------------------------

This table summarizes the assumptions used in this analysis.

The most favorable assumptions result in a positive B/C even when generated traffic is considered. The medium assumptions result in a positive B/C if generated traffic is ignored but a negative NPV if generated traffic is considered. The least favorable assumptions result in a negative B/C even when generated traffic is ignored. In each case, considering generated traffic has significant impacts on the results.

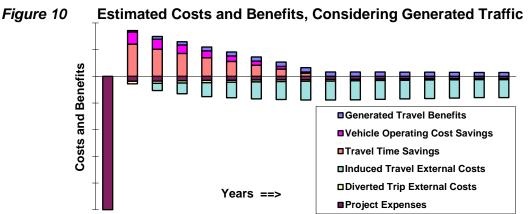
Figure 11 illustrates project benefits and costs based on "Medium" assumptions, ignoring generated traffic. This results in a positive NPV of \$45.2 million, implying that the project is economically worthwhile.





This figure illustrates annual benefits and costs when generated traffic is ignored, using "Medium" assumptions. Benefits are bars above the baseline, costs are bars below the baseline. Project expenses are the only cost category.

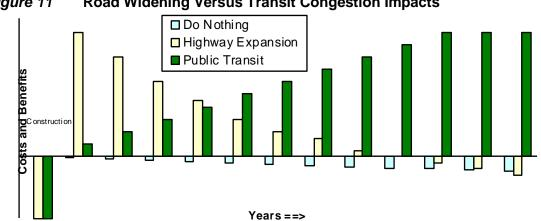
Figure 10 illustrates project evaluation when generated traffic is considered. Congestion reduction benefits decline, and additional external costs and consumer benefits are included. The NPV is -\$32.1 million, indicating the project is not worthwhile.



This figure illustrates benefits and costs when generated traffic is considered, using medium assumptions. Benefits are bars above the baseline, costs are bars below the baseline. It includes consumer benefits and external costs associated with generated traffic. Travel time and vehicle operating cost savings end after about 10 years, when traffic volumes per lane return to preproject levels, resulting in no congestion reduction benefits after that time.

This analysis indicates how generated traffic can have significant impacts on project assessment. Ignoring generated traffic exaggerates the benefits of highway capacity expansion by overestimating congestion reduction benefits and ignoring incremental external costs from generated traffic. This tends to undervalue alternatives such as road pricing, TDM programs, other modes, and "do nothing" options.

For example, Figure 11 compares three possible responses to congestion on a corridor with increasing traffic demand. Do nothing causes traffic congestion costs to increase over time. Expanding general traffic lanes imposes large initial costs due to construction delays, but provides large short-term congestion reduction benefits. However, these decline over time, due to induced traffic, and the additional vehicle travel imposes additional external costs including downstream congestion, increased parking demand, accident risk and pollution emissions. Building grade-separated public transit (either a bus lane or rail line) also imposes short-run congestion delays, and the congestion reduction benefits are relatively small in the short term but increase over time as transit ridership grows, networks expand, and development becomes more transit-oriented.



Road Widening Versus Transit Congestion Impacts Figure 11

A Do Nothing causes congestion costs to increase in the future. Highway expansion imposes short term construction delays, then large congestion reduction benefits, but these decline over time due to generated traffic. Grade-separated public transit provides smaller benefits in the short-term but these increase over time as public transit ridership grows.

Counter Arguments

"Widening roads to ease congestion is like trying to cure obesity by loosening your belt" Roy Kienitz, executive director of the Surface Transportation Policy Project

"Increasing highway capacity is equivalent to giving bigger shoes to growing children" Robert Dunphy of the Urban Land Institute

Some highway expansion advocates claim that generated traffic has minor implications for transport planning decisions . They argue that increased highway capacity contributes little to overall growth in vehicle travel compared with other factors such as increased population, employment and income (Heanue 1998; Burt and Hoover 2006), that increasing roadway capacity does reduce congestion (TRIP 1999; Bayliss 2008), and although new highways generate traffic, they still provide net benefits (Polzin 2022).

These arguments ignore critical issues and are often based on outdated data and inaccurate analysis. Overall travel trends indicate little about the cost effectiveness of particular policies and projects. For example, studies which indicate that, in the past, increased lane-miles caused minimal growth in vehicle travel (Burt and Hoover 2006), provide little guidance for future planning, since, in the past, much of the added highway lane-miles occurred on uncongested rural highways while most future highway expansion occurs on congested urban highways. Strategies that encourage more efficient use of existing capacity, such as commute trip reduction programs and road pricing, may provide greater social benefits, particularly considering all costs (Goodwin 1997).

Highway expansion advocates generally ignore or severely understate generated traffic and induced travel impacts. For example, Cox and Pisarski (2004) use a model that accounts for diverted traffic (trips shifted in time or route) but ignores shifts in mode, destination and trip frequency. Hartgen and Fields (2006) assume that generated traffic would fill just 15% of added roadway capacity, based on generated traffic rates during the 1960s and 1970s, which is unrealistically low when extremely congested roads are expanded. They ignore the incremental costs that result from induced vehicle travel, such as increased downstream traffic congestion, road and parking costs, accidents and pollution emissions. They claim that roadway capacity expansion reduces fuel consumption, pollution emissions and accidents, because they measure impacts per vehicle-mile and ignore increased vehicle miles. As a result they significantly exaggerate roadway expansion benefits and understate total costs.

Debates over generated traffic and its implications often reflect ideological perspectives concerning whether automobile travel (and therefore road capacity expansion) is "good" or "bad". To an economist, such arguments are silly. Some automobile travel provides large net benefits (high user value, poor alternatives, low external costs), and some provides negative net benefits (low user value, good alternatives, and large external costs). The efficient solution to congestion is to use pricing or other incentives to test consumers' willingness to pay for road space and capacity expansion.

If consumers only demand roadway improvements when they are shielded from the true costs, such projects are likely to be economically inefficient. Only if users are willing to pay the full incremental costs their vehicle use imposes can society be sure that increased road capacity and

the additional vehicle travel that results provides net benefits. Travel demand predictions based on underpriced roads overestimate the economically optimal level of roadway investments and capacity expansion. Increasing capacity in such cases is more equivalent to loosening a belt than giving a growing child larger shoes (see quotes above), since the additional vehicle travel is a luxury and economically inefficient.

Professor Michael Manville's 2024 report, *Induced Travel Estimation Revisited* critically examines the assumptions and methods used to evaluate the induced VMT caused by HOV and HOT lanes in California, including the use of a 1.0 elasticity of lane-miles to VMT, the treatment of VMT as a cost, and the assumption that increased vehicle travel reduces travel by other modes. However, despite his skepticism, he offers not replacement for these assumptions and methods.

Some highway advocates suggest there are equity reasons to subsidize roadway capacity expansion, to allow lower-income households access to more desirable locations, but most benefits from increased roadway capacity are captured by middle- and upper-income households (Deakin, et al. 2020). Improving travel choices for non-drivers tends to have greater equity benefits than subsidizing additional highway capacity since physically and economically disadvantaged people often rely on alternative modes.

Although highway projects are often justified for the sake of economic development, highway capacity expansion now provides little net economic benefit (Boarnet 1997). An expert review concluded, "The available evidence does not support arguments that new transport investment in general has a major impact on economic growth in a country with an already well-developed infrastructure" (SACTRA 1997). Melo, Graham and Canavan (2012) found a positive relationship between U.S. urban highway expansion and economic output between 1982 and 2009, but no reduction in long-term congestion. They conclude that other types of transportation system improvements could provide greater economic development benefits.

Alternative Transport Improvement Strategies

Generated traffic significantly reduces roadway capacity expansion benefits, making other congestion reduction solutions relatively more cost effective and beneficial. The article, *Spreading the Gospel of Induced Demand* (Klein, et al. 2022) argues that the general public misunderstands induced travel impacts and so tends to overestimate highway expansion benefits and underestimate the benefits of alternative congestion solutions.

Considering generated traffic tends to increase the estimated value of improvements to alternative modes (particularly grade-separated ridesharing and public transit services), transportation systems management, efficient road pricing, and transportation demand management strategies that result in more efficient use of existing roadway capacity. Although these strategies may not necessarily eliminate traffic congestion individually, an integrated package can significantly reduce congestion delays compared with what would otherwise occur, usually with less costs and greater total benefits than highway capacity expansion. Below are examples (VTPI 2001):

- Congestion pricing can provide travelers with an incentive to reduce their peak period trips and use space-efficient modes such as public transit, ridesharing, bicycling and walking.
- Commute trip reduction programs can provide a framework for encouraging commuters to drive less and rely more on travel alternatives.
- Land use management can increase access by bringing closer common destinations.
- Pedestrian and cycle improvements can increase mobility and access, and support other modes such as public transit (since transit users also depend on walking and cycling).
- Public transit service that offers door-to-door travel times and user costs that are competitive with driving can attract travelers from a parallel highway, limiting the magnitude of traffic congestion on that corridor.

Legal Issues

Environmental groups successfully sued the Illinois transportation agencies for failing to consider land use impacts and generated traffic in the Environmental Impact Statement (EIS) for I-355, a proposed highway extension outside the city of Chicago (Sierra Club 1997). The federal court concluded that the EIS was based on the "implausible" assumption that population in the rural areas would grow by the same amount with and without the tollroad, even though project was promoted as a way to stimulate growth. The court concluded that this circular reasoning afflicted the document's core findings. The judge required the agencies to prepare studies identifying the amount of development the tollroad would cause, and compare this with alternatives. The Court's order states:

Plaintiffs' argument is persuasive. Highways create demand for travel and expansion by their very existence...Environmental laws are not arbitrary hoops through which government agencies must jump. The environmental regulations at issue in this case are designed to ensure that the public and government agencies are well informed about the environmental consequences of proposed actions. The environmental impact statements in this case fail in several significant respects to serve this purpose. (ELCP)

In 2008 the California Attorney General recognized that regional transportation plans must consider induced travel impacts when evaluating the climate change impacts of individual projects to meet California Environmental Quality Act (CEQA) requirements (Brown 2008). CEQA requires that "[e]ach public agency shall mitigate or avoid the significant effects on the environment of projects that it carries out or approves whenever it is feasible to do so." The state Attorney General recognizes that transportation planning decisions, such as highway expansion projects, can have significant emission impacts due to induced vehicle travel.

Some new laws and regulations, such as California Senate Bill 743 (S.B. 743), prohibit the use of vehicle level of service (LOS) and similar measures as the sole basis for evaluating transportation improvement options; instead, policies and project are evaluated based on their ability to reduce vehicle miles traveled (VMT). This will require consideration of induced travel effects in analysis of roadway projects (Milam, et al. 2017).

In 2020, the California Department of Transportation established specific requirements for evaluating and mitigating the induced travel impacts of roadway expansion projects (Sundquist 2020), based on an extensive expert review (Caltrans 2020a). This analysis is based on lanemiles-to-induced-VMT elasticities, as specified in the *Transportation Analysis Framework: Induced Travel Analysis* report (Caltrans 2020b), and estimated by the National Center for Sustainable Transportation's <u>Induced Travel Calculator</u> (NCST 2019).

Conclusions

Urban traffic congestion tends to maintain equilibrium. Congestion reaches a point at which it discourages additional peak-period trips. Increasing road capacity allows more vehicle travel to occur. In the short term this consists primarily of generated traffic: vehicle travel diverted from other times, modes, routes and destinations. Over the long run an increasing portion consists of induced vehicle travel, resulting in a total increase in regional VMT. This has several implications for transport planning:

- Ignoring generated traffic underestimates the magnitude of future traffic congestion problems, overestimates the congestion reduction benefits of increasing roadway capacity, and underestimates the benefits of alternative solutions to transportation problems.
- Induced travel increases many external costs. Over the long term it helps create more automobile dependent transportation systems and land use patterns.
- The mobility benefits of generated traffic are relatively small since they consist of marginal value trips. Much of the benefits are often capitalized into land values.

Ignoring generated traffic results in self-fulfilling *predict and provide* planning: Planners extrapolate traffic growth rates to predict that congestion will reach *gridlock* unless capacity expands. Adding capacity generates traffic, which leads to renewed congestion with higher traffic volumes, and more automobile oriented transport and land use patterns. This cycle continues until road capacity expansion costs become unacceptable.

The amount of traffic generated depends on specific conditions. Expanding highly congested roads with considerable latent demand tends to generate significant amounts of traffic, providing only temporary congestion reductions.

Generated traffic does not mean that roadway expansion provides no benefits and should never be implemented. However, ignoring generated traffic results in inaccurate forecasts of impacts and benefits. Road projects considered cost effective by conventional analysis may actually provide little long-term benefit to motorists and make society overall worse off due to induced travel external costs. Other strategies may be better overall. Another implication is that highway capacity expansion projects should incorporate strategies to avoid increasing external costs, such as more stringent vehicle emission regulations to avoid increasing pollution and land use regulations to limit sprawl.

Framing the Congestion Question

If you ask people, "Do you think that traffic congestion is a serious problem?" they frequently answer yes. If you ask, "Would you rather solve congestion problems by improving roads or by using alternatives such as congestion tolls and other TDM strategies?" a smaller majority would probably choose the road improvement option. This is how transport choices are generally framed.

But if you present the choices more realistically by asking, "Would you rather spend a lot of money to increase road capacity to achieve moderate and temporary congestion reductions and bear higher future costs from increased motor vehicle traffic, or implement other types of transportation improvements?" the preference for road building is likely to decline.

References and Information Resources

ADB (2010), *Reducing Carbon Emissions from Transport Projects*, Asian Development Bank (<u>www.adb.org</u>); at <u>www.adb.org/evaluation/reports/ekb-carbon-emissions-transport.asp</u>.

Asif Ahmed and Peter Stopher (2014), "Seventy Minutes Plus or Minus 10 — A Review of Travel Time Budget Studies," *Transport Reviews*, Vo. 34:5, pp. 607-625 (DOI: 10.1080/01441647.2014.946460).

Paulo Anciaes, Yan Cheng and Stephen John Watkins (2025), "Policy Measures to Reduce Road Congestion: What Worked?, *Journal of Transport & Health*, Vo. 41 (<u>https://doi.org/10.1016/j.jth.2025.101984</u>).

Anupriya, Prateek Bansal and Daniel J. Graham (2023), "Congestion in Cities: Can Road Capacity Expansions Provide a Solution?," *Transportation Research Part A*, Vo. 174 (<u>https://doi.org/10.1016/j.tra.2023.103726</u>).

Richard Arnott and Kenneth Small (1994), "The Economics of Traffic Congestion," American Scientist, Vol. 82, Sept./Oct., pp. 446-455; at <u>www.jstor.org/stable/29775281</u>.

Lawrence C. Barr (2000), "Testing for the Significance of Induced Highway Travel Demand in Metropolitan Areas," *Transportation Research Record 1706*, Transportation Research Board (www.trb.org); at <u>http://trb.metapress.com/content/lq766w66540p7432/fulltext.pdf</u>.

Matthew Barth and Kanok Boriboonsomsin (2009), "Traffic Congestion and Greenhouse Gases," *Access 35*, (www.accessmagazine.org); at <u>https://bit.ly/3nwZIjb</u>.

David Bayliss (2008), *Misconceptions and Exaggerations about Roads and Road Building in Great Britain*, Royal Automobile Club Foundation (www.racfoundation.org/index.php?option=com_content&task=view&id=597&Itemid=35)

Marlon Boarnet (1997), *Direct and Indirect Economic Effects of Transportation Infrastructure*, UCTC (<u>www.uctc.net</u>).

Marlon Boarnet and Saksith Tan Chalermpong (2002), *New Highways, Induced Travel and Urban Growth Patterns: A "Before and After" Test*, Paper 559, University of California Transportation Center (<u>www.uctc.net</u>); at <u>http://tinyurl.com/yc6u76pk</u>.

Robert Burchell, et al. (1998), *Costs of Sprawl – Revisited*, TCRP Report 39, Transportation Research Board (<u>www.trb.org</u>).

Michael Burt and Greg Hoover (2006), *Build It and Will They Drive? Modelling Light-Duty Vehicle Travel Demand*, Conference Board of Canada (<u>www.conferenceboard.ca</u>); at <u>https://bit.ly/39IxQqZ</u>.

Edward G. Brown (2008), *Comments on the Notice of Preparation for Draft Environmental Impact Report for the Transportation 2035 Plan*, California Attorney General (<u>http://ag.ca.gov</u>); at <u>http://ag.ca.gov/globalwarming/pdf/comments_MTC_RT_Plan.pdf</u>. Jihye Byun, Sungjin Park and Kitae Jang (2017), "Rebound Effect or Induced Demand? Analyzing the Compound Dual Effects on VMT in the U.S.," *Sustainability*, (<u>www.mdpi.com/2071-1050/9/2/219/pdf</u>).

Caltrans (2020), *Transportation Analysis Framework: Induced Travel Analysis*, California Department of Transportation (<u>https://dot.ca.gov</u>); at <u>https://bit.ly/3aCYo7M</u>.

Alison Cassady, Tony Dutzik and Emily Figdor (2004), *More Highways, More Pollution: Road-Building and Air Pollution in American's Cities*, U.S. PIRG Education Fund (<u>www.uspirg.org</u>).

Robert Cervero (2002), "Induced Travel Demand: Research Design, Empirical Evidence, and Normative Policies," *Journal of Planning Literature*, Vol. 17, No. 1, pp. 4-19

Robert Cervero (2003), "Road Expansion, Urban Growth, and Induced Travel: A Path Analysis," *Journal of the American Planning Association*, Vol. 69, No. 2 (<u>www.planning.org</u>), pp. 145-163. Summarized in "Are Induced Travel Studies Inducing Bad Investments?," *ACCESS*, Number 22, University of California Transportation Center (<u>www.uctc.net</u>), Spring 2003, pp. 22-27.

Robert Cervero and Mark Hansen (2000), *Road Supply-Demand Relationships: Sorting Out Casual Linkages*, Institute of Transportation Studies, University of California (<u>www.uctc.net</u>).

CNU (2012), *Highways to Boulevards Program*, Congress for New Urbanism (<u>www.cnu.org/highways</u>).

Wendell Cox and Alan Pisarski (2004), *Blueprint 2030: Affordable Mobility And Access For All*, Georgians for Better Mobility (<u>http://ciprg.com/ul/gbt/atl-report-20040621.pdf</u>).

J. M. Dargay and P. B. Goodwin (1995), "Evaluation of Consumer Surplus with Dynamic Demand Changes." *Journal of Transport Economics and Policy*, Vo. XXIX, No. 2, pp. 179-93 (<u>www.jstor.org/stable/20053072</u>).

Elizabeth Deakin, et al. (2020), *Calculating and Forecasting Induced Vehicle Miles of Travel Resulting from Highway Projects: Findings and Recommendations from an Expert Panel*, California Department of Transportation (<u>https://dot.ca.gov</u>); at <u>https://bit.ly/3nwaf10</u>.

Patrick DeCorla-Souza (2000), "Estimating Highway Mobility Benefits," *ITE Journal* (<u>www.ite.org</u>), pp. 38-43. Also, Patrick DeCorla-Souza, "Evaluating the Trade-Offs Between Mobility and Air Quality," *ITE Journal*, February 2000, pp. 65-70.

Mark Delucchi (1996), "Total Cost of Motor-Vehicle Use," *Access* (<u>http://violet.berkeley.edu/~uctc</u>), No. 8, Spring 1996, pp. 7-13.

DfT (2007), *Transport Analysis Guidance*, UK Department For Transport (<u>www.webtag.org.uk</u>). The *Variable Demand Modelling* (<u>www.dft.gov.uk/webtag/documents/expert/unit3.10.1.php</u>) section describes methods for incorporating induced travel demand into project appraisal.

Anthony Downs (1992), *Stuck in Traffic*, Brookings Institution (<u>www.brookings.edu</u>); at <u>www.brookings.edu/book/stuck-in-traffic</u>.

Gilles Duranton and Matthew A. Turner (2011), "The Fundamental Law of Highway Congestion: Evidence from the US," *American Economic Review* (<u>www.aeaweb.org</u>); at <u>www.nber.org/papers/w15376</u> and <u>https://bit.ly/35H0jJk</u>.

Mary Ebeling (2014), *Re-Thinking the Urban Freeway*, State Smart Transportation Initiative (<u>https://ssti.us</u>) and Mayors Innovation Project; at <u>https://bit.ly/3mLriZG</u>.

EC (2004), *Reclaiming City Streets for People: Chaos or Quality Of Life?* European Commission (<u>www.ec.europa.eu</u>); at <u>http://ec.europa.eu/environment/pubs/pdf/streets_people.pdf</u>.

Reid Ewing and Shima Hamidi (2014), *Measuring Urban Sprawl and Validating Sprawl Measures*, University of Utah Metropolitan Research Center for the National Cancer Institute, the Brookings Institution and Smart Growth America (<u>www.smartgrowthamerica.org</u>); at <u>https://bit.ly/2I6StdG</u>.

FHWA (1998), *Surface Transportation Efficiency Analysis Model* (STEAM), Federal Highway Administration (<u>www.fhwa.dot.gov/steam</u>).

FHWA (1999), *Social Costs of Alternative Land Development Scenarios*, Federal Highway Administration (<u>www.fhwa.dot.gov/scalds/scalds.html</u>).

FHWA (2002), *Highway Economic Requirements System: Technical Report*, FHWA, USDOT (<u>https://trid.trb.org/view/725673</u>); at <u>https://rosap.ntl.bts.gov/view/dot/58541</u>.

FHWA (2004), *Induced Travel: Frequently Asked Questions*, Federal Highway Administration (<u>www.fhwa.dot.gov/planning/itfaq.htm</u>).

Georgios Fontaras, et al. (2014), "Development and Review of Euro 5 Passenger Car Emission Factors Based on Experimental Results over Various Driving Cycles," *Science of the Total Environment*, Vo. 468–469, Pages 1034-1042 (<u>https://doi.org/10.1016/j.scitotenv.2013.09.043</u>).

Miquel-Àngel Garcia-López, Ilias Pasidis, and Elisabet Viladecans-Marsal (2020), *Congestion in Highways when Tolls and Railroads Matter: Evidence from European Cities*, Universitat Autonoma of Barcelona (<u>https://ecap.uab.cat/RePEc/doc/wpdea2011.pdf</u>), Ideas (<u>https://ideas.repec.org</u>); at <u>https://ideas.repec.org/p/uab/wprdea/wpdea2011.html</u>.

Phil Goodwin (1996), "Empirical Evidence on Induced Traffic," *Transportation*, Vo. 23, No. 1, pp. 35-54 (<u>https://doi.org/10.1007/BF00166218</u>).

Phil Goodwin (1997), *Solving Congestion*, Inaugural lecture for the Professorship of Transport Policy, University College London; at <u>http://discovery.ucl.ac.uk/1244/1/2004_22.pdf</u>.

Phil B. Goodwin (1998), "The End of Equilibrium," in *Theoretical Foundations of Travel Choice Modelling*. edited by T. Garling et al., Elsevier, ISBN 0080430627.

Phil Goodwin (2002), "Disappearing Traffic? The Story So Far," Proceedings of the Institution of Civil Engineers; *Municipal Engineer*, Vo. 151, Issue 1 (<u>www.municipalengineer.com</u>) March 2002, pp. 13-22; at <u>www.onestreet.org/images/stories/Disappearing_traffic.pdf</u>.

Phil Goodwin and Robert B. Noland (2003), "Building New Roads Really Does Create Extra Traffic: A Response to Prakash et al.," *Applied Economics* (<u>www.tandf.co.uk/journals</u>).

Phil Goodwin and Lisa Hopkinson (2023), *Induced Traffic: Yet Again a Worryingly Overlooked Dimension in Crucial Road Planning and Appraisal Policy*, TAPAS.network (<u>https://tapas.network</u>); at <u>https://tapas.network/35/hopkinsongoodwin.php</u>.

Roger Gorham (2009), *Demystifying Induced Travel Demand*, Sustainable Transportation Technical Document, Sustainable Urban Transportation Project (<u>www.sutp.org</u>) and GTZ (<u>www.gtz.de</u>); at <u>http://tinyurl.com/l5q4ktp</u>.

Dan J. Graham, Emma J. McCoy and David A. Stephens (2014), "Quantifying Causal Effects of Road Network Capacity Expansions on Traffic Volume and Density via a Mixed Model Propensity Score Estimator," *Journal of the American Statistical Association*, Vol. 109, pp. 1440-1449, (<u>http://dx.doi.org/10.1080/01621459.2014.956871</u>); earlier version at <u>https://bit.ly/2CtzfBw</u>.

Susan Handy and Marlon G. Boarnet (2014), *Impact of Highway Capacity and Induced Travel on Passenger Vehicle Use and Greenhouse Gas Emissions; Technical Background Document,* California Air Resources Board (<u>www.arb.ca.gov</u>); at <u>https://bit.ly/204exJA</u>.

Susan Handy (2015), *Increasing Highway Capacity Unlikely to Relieve Traffic Congestion*, National Center for Sustainable Transportation (<u>http://ncst.ucdavis.edu</u>); at <u>https://bit.ly/1QIDn4z</u>.

Mark Hansen, et al. (1993), Air Quality Impacts of Urban Highway Capacity Expansion: Traffic Generation and Land Use Changes, Institute of Transport Studies (<u>www.uctc.net</u>); at <u>https://escholarship.org/uc/item/6zz3k76c</u>.

Mark Hansen (1995), "Do New Highways Generate Traffic?" *Access* No. 7 (<u>www.uctc.net</u>), Fall, pp.16-22; at <u>www.accessmagazine.org/fall-1995/do-new-highways-generate-traffic</u>.

Mark Hansen and Yuanlin Huang (1997), "Road Supply and Traffic in California Urban Areas," *Transportation Research A*, Vol. 31, No. 3, pp. 205-218; at <u>http://bit.ly/2A0Gi1C</u>.

David T. Hartgen (2003), *The Impact of Highways and Other Major Road Improvements on Urban Growth in Ohio*, The Buckeye Institute (<u>www.buckeyeinstitute.org</u>).

David T. Hartgen and M. Gregory Fields (2006), *Building Roads to Reduce Traffic Congestion in America's Cities: How Much and at What Cost?* Reason Foundation (<u>www.reason.org</u>).

Greig Harvey and Elizabeth Deakin (1993), A Manual of Regional Transportation Modeling Practice for Air Quality, National Association of Regional Councils (<u>www.narc.org</u>).

Kevin Heanue (1998), *Highway Capacity Expansion and Induced Travel; Evidence and Implications*, Circular 481, TRB (<u>www.trb.org</u>); at <u>https://bit.ly/3IEgF77</u>.

Peter Hills (1996), "What is Induced Traffic?" Transportation, Vol. 23, No. 1, pp. 5-16.

Kent M. Hymel, Kenneth A. Small and Kurt Van Dender (2010), "Induced Demand and Rebound Effects in Road Transport," *Transportation Research B* (<u>www.elsevier.com/locate/trb</u>), Vol. 44/10, Dec., pp. 1220-1241; at <u>www.socsci.uci.edu/~ksmall/Rebound_congestion_27.pdf</u>.

Kent Hymel (2019), "If You Build it, They Will Drive: Measuring Induced Demand for Vehicle Travel in Urban Areas," *Transport Policy*, Vo. 76, pp. 57-66 (doi.org/10.1016/j.tranpol.2018.12.006).

ICF Consulting (2005), Handbook on Integrating Land Use Considerations into Transportation Projects to Address Induced Growth, AASHTO; at <u>http://tinyurl.com/yyjhay7u</u>.

Induced Travel Calculator (<u>https://blinktag.com/induced-travel-calculator</u>), by the University of California Davis National Center for Sustainable Transportation, estimates the additional annual vehicle miles of travel (VMT) induced by state highway expansions.

ITDP (2012), *Death and Life of Urban Highways*, Institute for Transportation and Development Policy (<u>www.itdp.org</u>); at <u>www.itdp.org/2012/03/13/the-life-and-death-of-urban-highways</u>.

ITF (2021), *Reversing Car Dependency*, International Transport Forum (<u>www.itf-oecd.org</u>); at <u>www.itf-oecd.org/sites/default/files/docs/reversing-car-dependency.pdf</u>.

Peter Jacobsen (1997), "Liquid vs. Gas Models for Traffic," *Los Angeles Times*, Letters to Editor, 14 May 1997; at <u>www.latimes.com/archives/la-xpm-1997-05-14-me-58478-story.html</u>.

Annika K. Jägerbrand, et al. (2014), *Rebound Effects of Energy Efficiency Measures in the Transport Sector in Sweden*, The Swedish Energy Agency (<u>www.vti.se</u>); at <u>https://bit.ly/3zgzfQ0</u>.

Robert Johnston and Raju Ceerla (1996), "The Effects of New High-Occupancy Vehicle Lanes on Travel and Emissions," *Transportation Research*, Vol. 30A, No. 1, pp. 35-50.

Robert A. Johnston, et al. (2001), *Applying an Integrated Model to the Evaluation of Travel Demand Management Policies in the Sacramento Region*, Mineta Transportation Institute (<u>www.transweb.sjsu.edu</u>); at <u>http://transweb.sjsu.edu/publications/01-03.pdf</u>.

Nicholas J. Klein, et al. (2022), "Spreading the Gospel of Induced Demand," *Transfer Magazine*, Issue 9 (<u>https://transfersmagazine.org</u>); at <u>https://bit.ly/3arJWFj</u>.

Kara Kockelman (2011), "Traffic Congestion," Chapter 22, *Transportation Engineering Handbook*, McGraw Hill (<u>www.mhprofessional.com</u>); pre-print at <u>https://bit.ly/3PyX3Er</u>.

Robert Krol (2020), *Can We Build Our Way Out of Urban Traffic Congestion?*, Center for Growth and Opportunity at Utah State University (<u>www.thecgo.org</u>); at <u>https://bit.ly/2ZvbDUv</u>.

Douglass Lee, Lisa Klein and Gregorio Camus (1999), "Induced Traffic and Induced Demand," *Transportation Research Record 1659*, TRB (<u>www.trb.org</u>), pp. 68-75 (<u>doi.org/10.3141/1659-09</u>).

Todd Litman (2001a), *What's It Worth? Life Cycle and Benefit/Cost Analysis for Evaluating Economic Value*, Presented at Internet Symposium on Benefit-Cost Analysis, Transportation Association of Canada (<u>www.tac-atc.ca</u>); at <u>www.vtpi.org/worth.pdf</u>.

Todd Litman (2001), "Generated Traffic: Implications for Transport Planning," *ITE Journal*, Vo. 71/4, Institute of Transportation Engineers (<u>www.ite.org</u>), pp. 38-47; at <u>www.vtpi.org/gentraf.pdf</u>.

Todd Litman (2003), *Transportation Cost Analysis: Techniques, Estimates and Implications*, Victoria Transport Policy Institute (<u>www.vtpi.org/tca</u>).

Todd Litman (2009), *Transportation Elasticities*, Victoria Transport Policy Institute (<u>www.vtpi.org</u>); at <u>www.vtpi.org/elasticities.pdf</u>.

Todd Litman (2012), "Changing North American Vehicle-Travel Price Sensitivities: Implications for Transport and Energy Policy" *Transport Policy* (http://dx.doi.org/10.1016/j.tranpol.2012.06.010); at www.vtpi.org/VMT_Elasticities.pdf.

Todd Litman (2013), *Transport Elasticities: Impacts on Travel Behaviour: Understanding Transport Demand To Support Sustainable Travel Behavior*, Technical Document #11, Sustainable Urban Transport Project (<u>www.sutp.org</u>) and GIZ (<u>www.giz.de</u>); at <u>https://sutp.org/publications/transport-elasticities-impacts-on-travel-behaviour</u>.

Todd Litman (2014), *Congestion Evaluation Best Practices*, International Transportation Economic Development Conference, Dallas, Texas; at <u>www.vtpi.org/ITED_congestion.pdf</u>.

Todd Litman (2014b), *Congestion Costing Critique: Critical Evaluation of the 'Urban Mobility Report,'* Victoria Transport Policy Institute (<u>www.vtpi.org</u>); at <u>www.vtpi.org/UMR_critique.pdf</u>.

Todd Litman (2016), *Transportation Land Use Impacts*, Victoria Transport Policy Institute (<u>www.vtpi.org</u>); at <u>www.vtpi.org/landuse.pdf</u>.

Todd Litman (2019), *Smart Congestion Relief: Comprehensive Analysis of Traffic Congestion Costs and Congestion Reduction Benefits,* Victoria Transport Policy Institute (<u>www.vtpi.org</u>); at <u>www.vtpi.org/cong_relief.pdf</u>.

Todd Litman (2021), *Not So Fast: Better Speed Valuation for Transportation Planning*, Victoria Transport Policy Institute (<u>www.vtpi.org</u>); at <u>https://vtpi.org/nsf.pdf</u>.

Todd Litman (2023), *Are Vehicle Travel Reduction Targets Justified?*, World Congress for Transportation Research, Montreal (<u>http://wctr2023.ca</u>); at <u>www.vtpi.org/vmt_red.pdf</u>.

William R. Loudon, Janaki Parameswaran and Brian Gardner (1997), "Incorporating Feedback in Travel Forecasting: Methods, Pitfalls and Common Concerns," *Transportation Research Record 1607*, TRB (<u>www.trb.org</u>), pp. 185-195; at <u>http://trb.metapress.com/content/120399</u>.

Peter Mackie (1996), "Induced Traffic and Economic Appraisal," *Transportation*, Vol. 23 (<u>https://doi.org/10.1007/BF00166222</u>).

Michael Manville (2024), *Induced Travel Estimation Revisited*, UCLA Institute of Transportation Studies; at <u>https://escholarship.org/uc/item/8m98c8j1</u>.

Cesare Marchetti (1994), "Anthropological Invariants in Travel Behaviour, *Technological Forecasting and Social Change*," p. 75-88; at <u>https://bit.ly/2sYBJjR</u>. Also see Jesse H. Ausubel and Cesare Marchetti (2001), "Evolution of Transport," *Industrial Physicist*; at <u>https://bit.ly/3v1IgZz</u>.

Norman Marshall (2016), A Statistical Model of Regional Traffic Congestion in the United States, TRB Annual Meeting (<u>https://trid.trb.org/view/1392295</u>); at <u>https://bit.ly/3GNI2L1</u>.

Jamal Mamkhezri and Mohsen Khezri (2024), "Vehicle Miles Traveled Induced Demand, Rebound Effect, and Price and Income Elasticities: A US Spatial Econometric Analysis," *Transport Policy*, Vo. 158 (<u>https://doi.org/10.1016/j.tranpol.2024.09.023</u>).

METRO (2022), *Climate Emissions Analysis: Metro's Indirect Impact on Greenhouse Gas Emissions*, Los Angeles Region METRO (<u>www.metro.net</u>); at <u>https://bit.ly/3B5QGDo</u>.

David Metz (2021), "Economic Benefits of Road Widening: Discrepancy Between Outturn and Forecast," *Transportation Research Part A*, Vo. 147, pp. 312-319 (https://doi.org/10.1016/j.tra.2021.03.023).

Ronald T. Milam, et al. (2017), "Closing the Induced Vehicle Travel Gap Between Research and Practice," *Transportation Research Record 2653* (<u>https://doi.org/10.3141/2653-02</u>).

Adam Millard-Ball and Michael Rosen (2025), *Road Capacity as a Fundamental Determinant of Vehicle Travel*, Uni. Calif. Institute of Transportation Studies (<u>doi.org/10.7922/G2Q52N05</u>).

Martin Mogridge (1997), "The Self-Defeating Nature of Urban Road Capacity Policy; A Review of Theories, Disputes and Available Evidence," *Transport Policy*, Vo. 4, No. 1, pp. 5-23; at <u>https://bit.ly/39F3Try</u>. Also see *Lewis-Mogridge Position*, Wikipedia (<u>http://en.wikipedia.org/wiki/Lewis-Mogridge Position</u>).

Patricia C. Melo, Daniel J. Graham and Shane Canavan (2012), "Effects of Road Investments on Economic Output and Induced Travel Demand," *Transportation Research Record 2297*, Transportation Research Board (<u>www.trb.org</u>), pp. 163-171; at <u>http://tinyurl.com/mwdvfsl</u>.

Petter Næss, Morten Skou Nicolaisen and Arvid Strand (2012), "Traffic Forecasts Ignoring Induced Demand: a Shaky Fundament for Cost-Benefit Analyses," *European Journal of Transport and Infrastructure Research*, Vol. 12 (3), pp. 291-301; at <u>https://bit.ly/2OR84SC</u>.

NCST (2019), *Induced Travel Calculator*, National Center for Sustainable Transportation (<u>https://ncst.ucdavis.edu</u>); at <u>https://blinktag.com/induced-travel-calculator</u>.

Peter Newman and Jeff Kenworthy (1998), *Sustainability and Cities; Overcoming Automobile Dependency*, Island Press (<u>www.islandpress.org</u>).

Øyvind Lervik Nilsen, Torbjørn Stigen and Tor Kristian Stevik (2024), "Impacts of Highway Induced Land Use Changes on Transport Demand," Transportation Research Procedia 78 (<u>10.1016/j.trpro.2024.02.072</u>).

Robert Noland (2001), "Relationships Between Highway Capacity and Induced Vehicle Travel," *Transportation Research A*, Vo. 35/1, pp. 47-72 (<u>doi.org/10.1016/S0965-8564(99)00047-6</u>).

Robert B. Noland and Lewison L. Lem (2002), "A Review of the Evidence for Induced Travel and Changes in Transportation and Environmental Policy in the US and the UK," *Transportation Research D*, Vol. 7, No. 1 (www.elsevier.com/locate/trd), pp. 1-26.

Robert Noland and Mohammed A. Quddus (2006), "Flow Improvements and Vehicle Emissions: Effects of Trip Generation and Emission Control Technology," *Transportation Research D*, Vo. 11 (www.elsevier.com/locate/trd), pp. 1-14; at <u>https://bit.ly/3kueGX5</u>.

Robert B. Noland and Christopher S. Hanson (2013), "How Does Induced Travel Affect Sustainable Transport Policy," *Transportation Beyond Oil: Policy Choices for a Multimodal Future*, (John Renne and Billy Fields, eds), *Island Press* (<u>www.islandpress.com</u>), pp. 70-85.

John Odgers (2009), *Have All The Travel Time Savings On Melbourne' Road Network Been Achieved?*, A GAMUT Discussion Paper, School of Management, RMIT University; at www.abp.unimelb.edu.au/gamut/pdf/have-all-the-time-savings-been-achieved.pdf.

M. Özuysal and S. Tanyel (2008), "Induced Travel Demand in Developing Countries: Study of State Highways in Turkey," *Journal of Urban Planning and Development*, Vo. 134, No 2, pp. 78-87; abstract at <u>http://ascelibrary.org/upo/resource/1/jupddm/v134/i2/p78_s1</u>.

Steven E. Polzin (2022), *Induced Demand's Effect on Freeway Expansion*, Reason Foundation (<u>https://reason.org</u>); at <u>https://tinyurl.com/46ha8ztm</u>.

Mohammad Lutfur Rahmana, Douglas Bakerb and M. Shafiq-Ur Rahmanc (2020), "Modelling Induced Travel Demand in a Developing Country: Evidence from Dhaka, Bangladesh," *Transportation Research Procedia 48*, pp. 3439–3456 (10.1016/j.trpro.2020.08.108); at www.sciencedirect.com/science/article/pii/S235214652030524X.

Stuart Ramsey (2005), "Of Mice and Elephants," *ITE Journal*, Vo. 75/9 (<u>www.ite.org</u>), pp. 38-41; at <u>https://bit.ly/2MuCKfX</u>.

Caroline Rodier, et al. (2001), Anatomy of Induced Travel; Using an Integrated Land Use and Transportation Model in the Sacramento Region, Transportation Research Board Annual Meeting (www.trb.org); at http://tinyurl.com/f2px2r34.

Peter Romilly (2004), "Welfare Evaluation With a Road Capacity Constraint," *Transportation Research A*, Vol. 38/4 (DOI: 10.1016/j.tra.2003.12.001), pp. 287-303; at <u>https://bit.ly/3lwiNmW</u>.

SACTRA (1994), *Trunk Roads and the Generation of Traffic*, Standing Advisory Committee on Trunk Road Assessment, UKDoT, HMSO (London; <u>www.roads.detr.gov.uk/roadnetwork</u>).

SACTRA (1997), *Transport Investment, Transport Intensity and Economic Growth: Interim Report,* Standing Committee on Trunk Road Assessment, Dept. of Environment, Transport and Regions (www.roads.detr.gov.uk/roadnetwork/heta/sactra98.htm).

Robert G. Schiffer, M. Walter Steinvorth and Ronald T. Milam (2005), *Comparative Evaluations* on the Elasticity of Travel Demand, TRB Paper 05-0313 (www.trb.org); at <u>https://bit.ly/3Q1LZzU</u>.

Benjamin Schneider (2018), *Induced Demand*, CityLab University (<u>www.bloomberg.com/citylab</u>); at <u>https://bloom.bg/2VDYfwd</u>.

SHIFT Calculator (<u>https://shift.rmi.org</u>). The *State Highway Induced Frequency of Travel* (SHIFT), developed by the Rocky Mountain Institute, estimates long-run (i.e., after 5 to 10 years) induced vehicle travel and emissions impacts from highway expansions in U.S. urban regions. It is based on <u>methodologies</u> developed for California's <u>Transportation Analysis Framework</u>.

Sierra Club (1997), Ill. Chapter v U.S. Dept. of Transp. (962 F supp. 1037, ND III 1997).

STPP (1998), *Do New Roads Cause Congestion?*, Surface Transportation Policy Project (www.transact.org); at www.transact.org/congestion/analysis.htm.

Eric Sundquist (2020), *California Highway Projects Face Review for Induced Travel*, State Smart Transportation Initiative (<u>www.ssti.us</u>); at <u>https://bit.ly/2VW5pev</u>.

TfA (2020), *The Congestion Con: How More Lanes and More Money Equals More Traffic*, Transportation for America (<u>http://t4america.org</u>); at <u>https://tinyurl.com/38uhmdzh</u>.

Aud Tennøy, Anders Tønnesen and Frants Gundersen (2019), "Effects of Urban Road Capacity Expansion – Experiences from Two Norwegian Cases," *Transportation Research Part D: Transport and Environment*, Vol. 69, pp. 90-106 (<u>https://doi.org/10.1016/j.trd.2019.01.024</u>).

TØI (2009), *Does Road Improvement Decrease Greenhouse Gas Emissions*? Norwegian Centre for Transport Research (<u>www.toi.no</u>); summary at <u>https://bit.ly/3HhHM6x</u>.

Transportation, Vol. 23, No. 1, February 1996. Special issue devoted to induced travel.

TRIP (1999), *The Best Solutions to Traffic Congestion: Dispelling the Myths about the Impact of Expanding Roads*, The Road Information Program (<u>www.tripnet.org</u>).

TRISP (2005), "Treatment of Induced Traffic," *Economic Evaluation Notes*, UK Department for International Development and the World Bank (<u>www.worldbank.org</u>); at <u>http://tinyurl.com/p9fx4j92</u>.

UKERC (2007), '*Rebound Effects' Threaten Success of UK Climate Policy*, UK Energy Research Centre (<u>www.ukerc.ac.uk</u>); at <u>www.ukerc.ac.uk/support/tiki-index.php?page=0710ReboundEffects</u>.

William S. Vickrey (1969), "Congestion Theory and Transport Investment," *American Economic Review*, Vol. 59/2, May, pp. 251-260; at <u>https://bit.ly/2S0pkrB</u>.

Jamey M. B. Volker, Amy E. Lee and Susan Handy (2020), "Induced Vehicle Travel in the Environmental Review Process," *Transportation Research Record* (doi.org/10.1177/0361198120923365). Also see, Jamey, Volker and Handy (2021), *The Induced Travel Calculator and its Applications*, University of California Institute of Transportation Studies (http://dx.doi.org/10.7922/G22F7KQH).

Wanle Wang, Ming Zhong and John Douglas Hunt (2019), "Analysis of the Wider Economic Impact of a Transport Infrastructure Project Using an Integrated Land Use Transport Model," *Sustainability* 11(2):364 (DOI: 10.3390/su11020364).

Huw C. W. L. Williams and Yaeko Yamashita (1992), "Travel Demand Forecasts and the Evaluation of Highway Schemes Under Congested Conditions," *Journal of Transport Economics and Policy*, Vol. 26, No. 3, pp. 261-282 (www.jstor.org/stable/20052987).

Clark Williams-Derry (2007), *Increases in Greenhouse-Gas Emissions from Highway-Widening Projects*, Sightline Institute (<u>www.sightline.org</u>); at <u>https://bit.ly/3pJ3haw</u>.

WSP (2018), *Latest Evidence on Induced Travel Demand: An Evidence Review*, UK Department for Transport (<u>www.gov.uk</u>); at <u>https://bit.ly/3eeCm0r</u>.

Enjian Yao and Takayuki Morikawa (2005), "A Study of an Integrated Intercity Travel Demand Model," *Transportation Research A*, Vol. 39/4, pp 367-381 (<u>doi.org/10.1016/j.tra.2004.12.003</u>).

Hyejin Youn, Hawoong Jeong and Michael T. Gastner (2008), "The Price of Anarchy in Transportation Networks: Efficiency and Optimality Control," *Journal of Physical Letters*; at http://arxiv.org/PS_cache/arxiv/pdf/0712/0712.1598v4.pdf and https://arxiv.org/PS_cache/arxiv/pdf/0712/0712.1598v4.pdf and https://arxiv.org/PS_cache/arxiv/pdf/0712/0712.1598v4.pdf and https://arxiv.org/PS_cache/arxiv/pdf/0712/0712.1598v4.pdf and https://bit.ly/3vRUZOJ.

David Zipper (2021), "The Unstoppable Appeal of Highway Expansion," *Bloomberg* (<u>www.bloomberg.com</u>); at <u>https://tinyurl.com/vv4jv82e</u>.

www.vtpi.org/gentraf.pdf